# PART EIGHT

# **BY-LAW SCHEDULES**

### 8. BY-LAW SCHEDULES

(a) The following Schedules "A1", "A2", "A3", "A4", "A5" and "A6", which are attached hereto and form part of this By-law, contain thereon the various Zone classifications for all lands within the Township. The Schedules apply to the following lands within the Township:

i.	Schedule "A1"& "A2"	Uxbridge Urban Area
ii.	Schedule "A3"	Corporation of the Township of Uxbridge South
iii.	Schedule "A4"	Unincorporated Hamlets of Coppins Corners, Goodwood and Siloam
iv.	Schedule "A5"	Corporation of the Township of Uxbridge North
vi.	Schedule "A6"	Unincorporated Hamlets of Leaskdale, Sandford, Udora and Wagner Lake and Zephyr

(b) The following Schedules "B1" and "B2", which are attached hereto and form part of this By-law, designate thereon the improved public Township roads which existed as of the date of final passing of this By-law. The Schedules apply to the following lands within the Township:

i.	Schedule "B1"	Uxbridge Urban Area Improved Public Township Roads
ii.	Schedule "B2"	Former Townships of Scott and Uxbridge Improved Public Township Roads

#### 349

#### **EXPLANATORY NOTE**

### IMPERIAL EQUIVALENTS OF METRIC SYSTEM OF MEASURE

The following chart is intended to advise the reader of the metric measurements appearing in this Bylaw and the approximate equivalent in the previous Imperial or British system of measure. This chart is for reference purposes only and to assist the reader in the interpretation of the By-law. In no instance should the Imperial System equivalent be used to determine any requirement of this By- law. Rather, all measurements are to be in the metric system and in accordance with the provisions of this By-law which serve to regulate the erection or use of any building or structure.

### METRIC SYSTEM

### APPROXIMATE EQUIVALENT IMPERIAL MEASURE

#### AREA MEASUREMENTS

Square Metres	Square Feet
9,200	99,030
8,000	86,110
7,500	80,730
4,000	43,060
3,000	32,290
2,300	24,760
2,050	22,065
1,900	20,450
1,850	19,915
1,400	15,070
1,150	12,380
1,000	10,765
900	9,690
743	8,000
600	6,460
550	5,920
525	5,650
496	5,340
460	4,950
325	3,500
300	3,230
280	3,015
260	2,800
240	2,585
185	1,990
160	1,720
110	1,184
93	1,000
84	904 752
70	753
65	700
55	592 462
43 40	463
38	430 409
35	409 376
31	376
30	323
24	258
20	238
9	97
	71

### **EXPLANATORY NOTE**

### IMPERIAL EQUIVALENTS OF METRIC SYSTEM OF MEASURE

### METRIC SYSTEM

•

### APPROXIMATE EQUIVALENT <u>IMPERIAL MEASURE</u>

### AREA MEASUREMENTS

HECTARES		ACRES
40		100
38.5		95
10		25
1.9		5
	LINEAR MEASUREMENTS	
Metres		Feet

	LINLAR MLASOREMENTS	
Metres	Feet	
550	1,805	
300	985	
215	705	
200	655	
105	344	
100	328	
90	295	
75	246	
68	223	
63	207	
60	197	
55	180	
50	164	
48	157	
46	151	
45	148	
43	141	
41	135	
40	131	
38	125	
36.5	120	
36	118	
35	115	
33	108	
30.5	100	
30	98	
28	92	
26	85	
25	82	
24	79	
23	75	
22.5	74	
22	72	
21.5	70	
21	69	
20	66	
18	59	
17	56	
16	52	
15.8	51	.8

### **EXPLANATORY NOTE**

### IMPERIAL EQUIVALENTS OF METRIC SYSTEM OF MEASURE

15	49
15 13	43

### METRIC SYSTEM

### APPROXIMATE EQUIVALENT IMPERIAL MEASURE

•

	LINEAR MEASUREMENTS
Metres	Feet
12	39
11.5	38
10.5	34
10	33
9	29
8.5	28
8	26
6	20
5.8	19
5.5	18
5	16
4	13
3.5	11
3	10
2.1	7
2	6.5
1.8	6
1.5	5
1.2	4
0.6	2
0.45	1.5

### METRIC SYSTEM

<u>Kilometres</u>

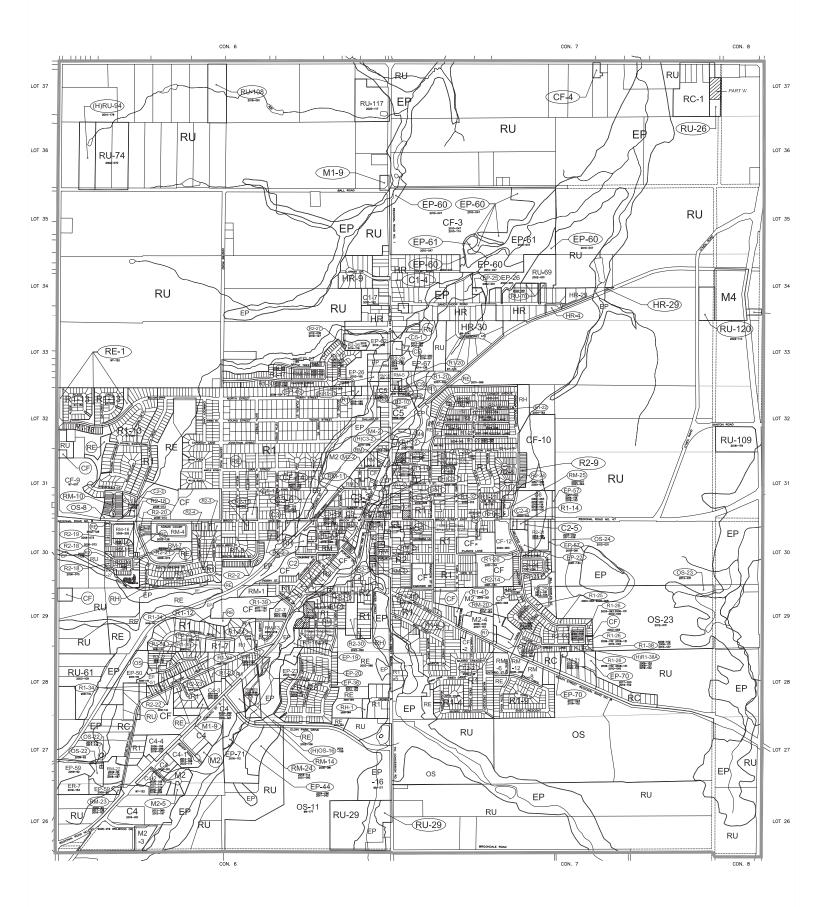
3.2

APPROXIMATE EQUIVALENT IMPERIAL MEASURE

ľ	Mi	les

2

#### SCHEDULE 'A1' and 'A2' ZONE MAP CORPORATION OF THE TOWNSHIP OF UXBRIDGE



#### GENERAL ZONE CATEGORIES

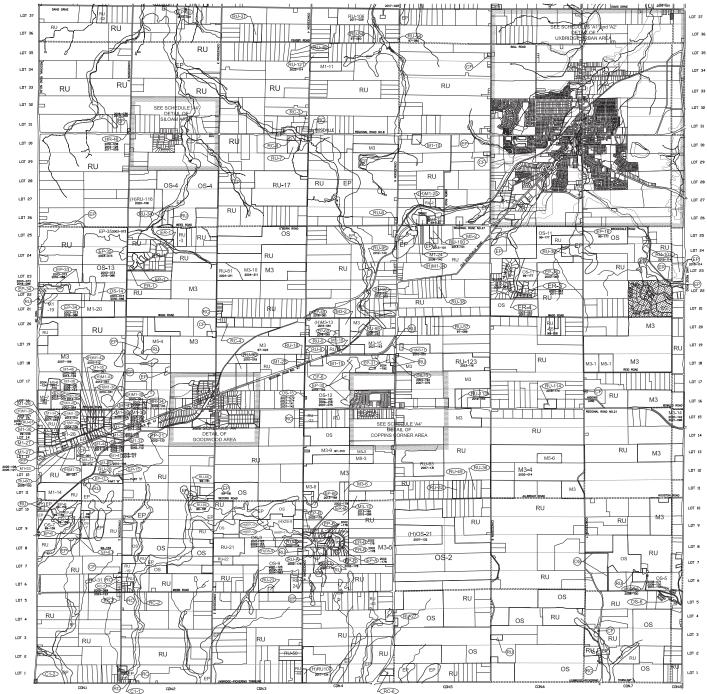
#### Lands Affected By A Freestanding By-law

- ENVIRONMENTAL PROTECTION ZONE OS RECREATIONAL OPEN SPACE ZONE
- RE RECREATIONAL ZONE
- RU RURAL ZONE
- HR HAMLET RESIDENTIAL ZONE
- R1 RESIDENTIAL FIRST DENSITY ZONE R2 RESIDENTIAL SECOND DENSITY ZONE RM RESIDENTIAL MULTIPLE DENSITY ZONE
- C2 LOCAL COMMERCIAL ZONE C3 GENERAL COMMERCIAL ZONE
- C4 CORRIDOR COMMERCIAL/MIXED USE ZONE
- M1 RURAL INDUSTRIAL ZONE
- M2 URBAN INDUSTRIAL ZONE
- M4 WASTE DISPOSAL ZONE

chedule 'A1' and 'A2' has been prepared for consolidation purposes o porates those amendments to Schedule 'A1' and Schedule 'A2' as of ber 31, 2023. For accurate reference, the original of the individual should be consulted.

- RC RESIDENTIAL CLUSTER ZONE
- RH RESIDENTIAL HOLDING ZONE
- CF COMMUNITY FACILITY ZONE C1 HAMLET COMMERCIAL ZONE

#### SCHEDULE 'A3' ZONE MAP CORPORATION OF THE TOWNSHIP OF UXBRIDGE



RC-6

#### GENERAL ZONE CATEGORIES

RC RECREATIONAL CLUSTER ZONE

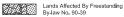
M3 RURAL RESOURCE EXTRACTION ZONE

ð

ER ESTATE RESIDENTIAL ZONE

M1 RURAL INDUSTRIAL ZONE

- EP ENVIRONMENTAL PROTECTION ZONE
- OS RECREATIONAL OPEN SPACE ZONE
- RU RURAL ZONE
- CF COMMUNITY FACILITY ZONE
- M5 AGGREGATE PROCESSING ZONE

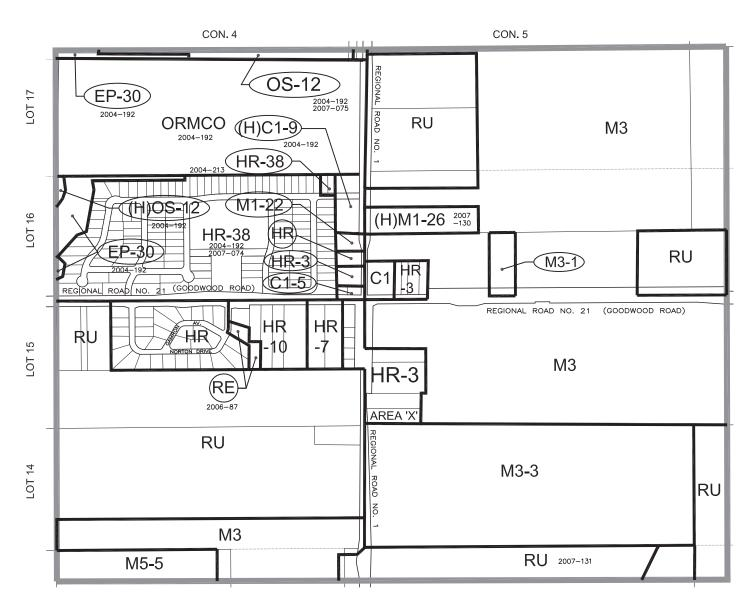




RC

This Schedule 'A3' has been prepared for consolidation purposes only. It Incorporates those amendments to Schedule 'A3' as of December 31, 2023. For accurate reference, the original of the individual by-law should be consolided.

## ZONE MAP CORPORATION OF THE TOWNSHIP OF UXBRIDGE



### DETAIL OF COPPINS CORNERS AREA

#### **GENERAL ZONE CATEGORIES**

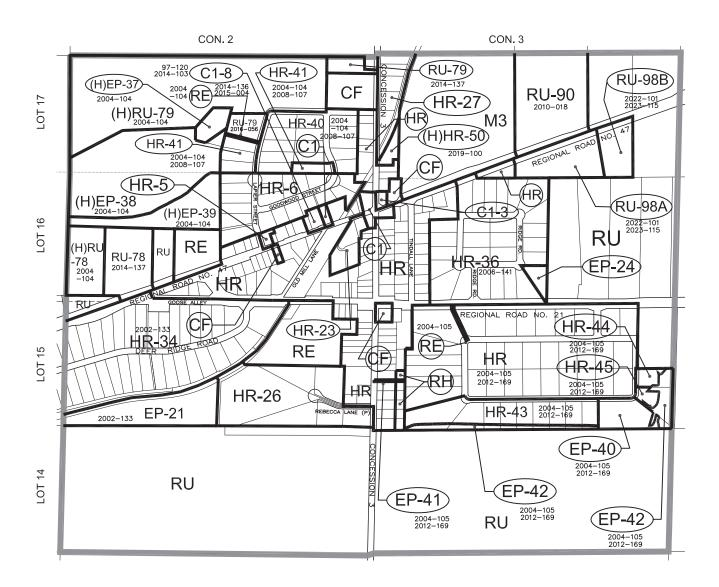
- EP ENVIRONMENTAL PROTECTION ZONE
- RE RECREATIONAL ZONE
- RU RURAL ZONE
- HR HAMLET RESIDENTIAL ZONE
- C1 HAMLET COMMERCIAL ZONE
- CF COMMUNITY FACILITY ZONE
- M1 RURAL INDUSTRIAL ZONE
- M3 RURAL RESOURCE EXTRACTION ZONE



This Schedule 'A4' has been prepared for consolidation purposes only. It incorporates those amendments to Schedule 'A4' as of December 31, 2023. For accurate reference, the original of the individual by-law should be consulted.

50 100 200 METRES

## ZONE MAP CORPORATION OF THE TOWNSHIP OF UXBRIDGE



## DETAIL OF GOODWOOD AREA

#### **GENERAL ZONE CATEGORIES**

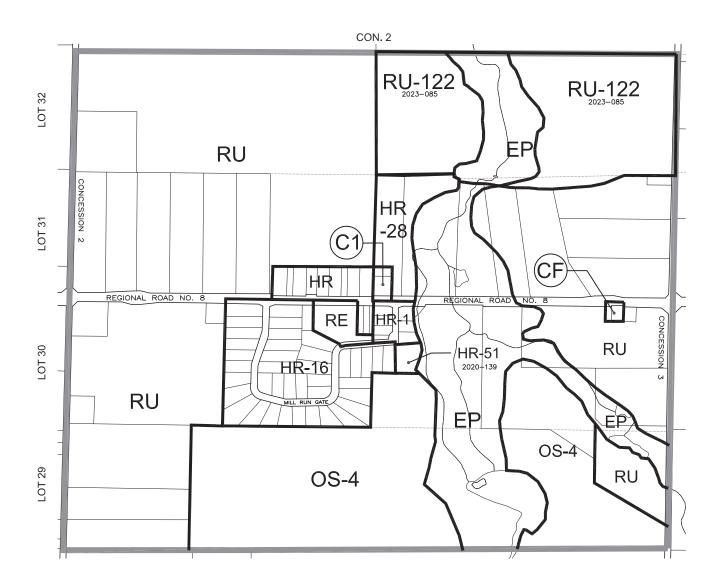
- EP ENVIRONMENTAL PROTECTION ZONE
- RE RECREATIONAL ZONE
- RU RURAL ZONE
- HR HAMLET RESIDENTIAL ZONE
- C1 HAMLET COMMERCIAL ZONE
- CF COMMUNITY FACILITY ZONE
- M1 RURAL INDUSTRIAL ZONE

#### Note:

This Schedule 'A4' has been prepared for consolidation purposes only. It incorporates those amendments to Schedule 'A4' as of December 31, 2023. For accurate reference, the original of the individual by-law should be consulted.

POD METRES 50 100

## ZONE MAP CORPORATION OF THE TOWNSHIP OF UXBRIDGE



## DETAIL OF SILOAM AREA

#### **GENERAL ZONE CATEGORIES**

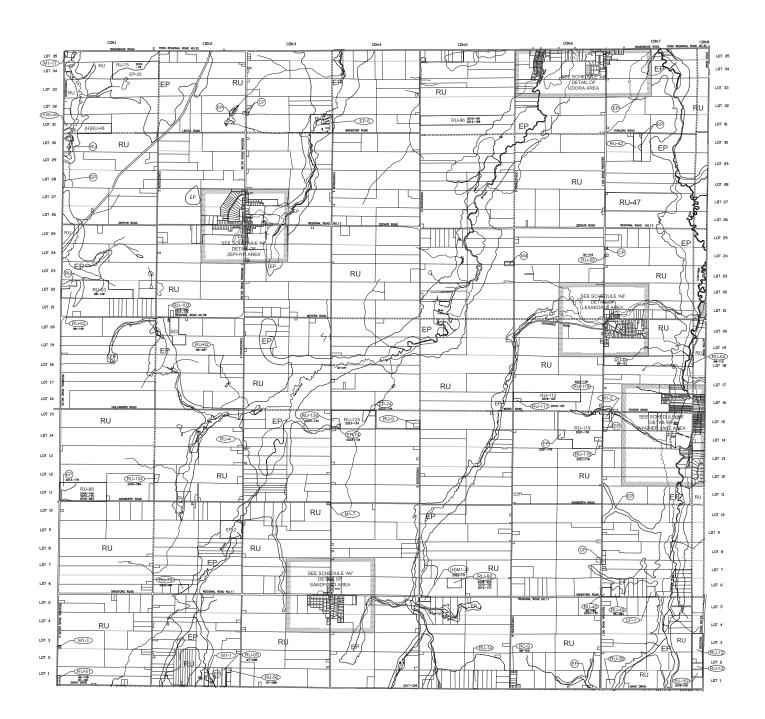
- EP ENVIRONMENTAL PROTECTION ZONE
- RE RECREATIONAL ZONE
- RU RURAL ZONE
- HR HAMLET RESIDENTIAL ZONE
- C1 HAMLET COMMERCIAL ZONE
- CF COMMUNITY FACILITY ZONE
- M1 RURAL INDUSTRIAL ZONE

#### Note:

This Schedule 'A4' has been prepared for consolidation purposes only. It incorporates those amendments to Schedule 'A4' as of December 31, 2023. For accurate reference, the original of the individual by-law should be consulted.

200 METRES 50 100

#### SCHEDULE 'A5' ZONE MAP CORPORATION OF THE TOWNSHIP OF UXBRIDGE



#### GENERAL ZONE CATEGORIES

- EP ENVIRONMENTAL PROTECTION ZONE
- OS RECREATIONAL OPEN SPACE ZONE
- RU RURAL ZONE
- CF COMMUNITY FACILITY ZONE
- SR SHORELINE RESIDENTIAL
- RC
   RECREATIONAL CLUSTER ZONE

   ER
   ESTATE RESIDENTIAL ZONE

   M1
   RURAL INDUSTRIAL ZONE
- M3 RURAL RESOURCE EXTRACTION ZONE
- M5 AGGREGATE PROCESSING ZONE

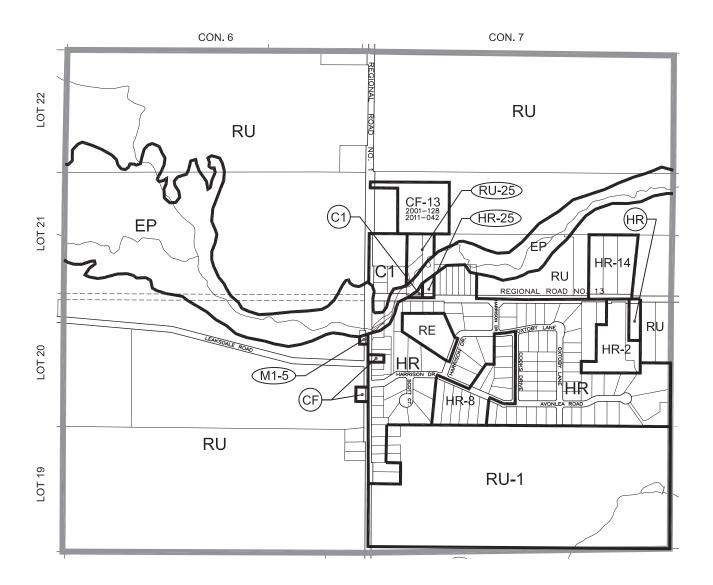
ø



Note:

This Schedule 'A5' has been prepared for consolidation purposes only. It incorporates those amendments to Schedule 'A5' as of December 31, 2023. For accurate reference, the original of the individual by-law should be consulted.

## ZONE MAP CORPORATION OF THE TOWNSHIP OF UXBRIDGE



## DETAIL OF LEASKDALE AREA

#### **GENERAL ZONE CATEGORIES**

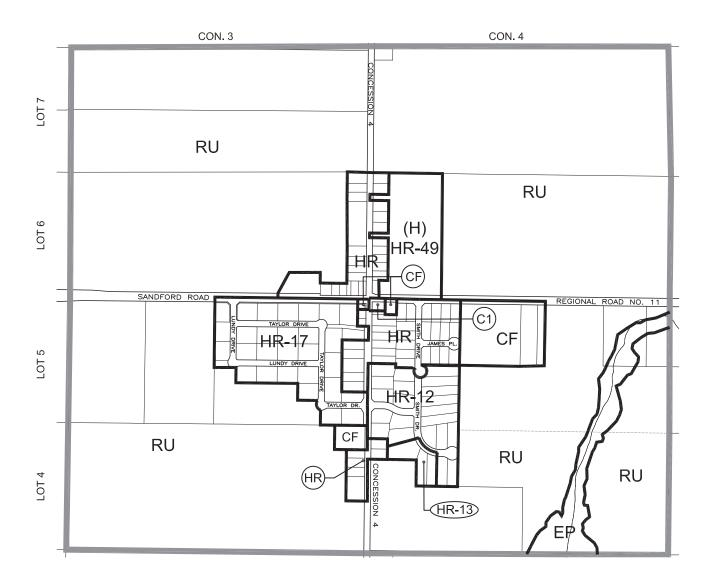
- EP ENVIRONMENTAL PROTECTION ZONE
- RE RECREATIONAL ZONE
- RU RURAL ZONE
- HR HAMLET RESIDENTIAL ZONE
- C1 HAMLET COMMERCIAL ZONE
- CF COMMUNITY FACILITY ZONE
- M1 RURAL INDUSTRIAL ZONE



This Schedule 'A6' has been prepared for consolidation purposes only. It incorporates those amendments to Schedule 'A6' as of December 31, 2023. For accurate reference, the original of the individual by-law should be consulted.

100 -----METRES

## ZONE MAP CORPORATION OF THE TOWNSHIP OF UXBRIDGE



## DETAIL OF SANDFORD AREA

#### **GENERAL ZONE CATEGORIES**

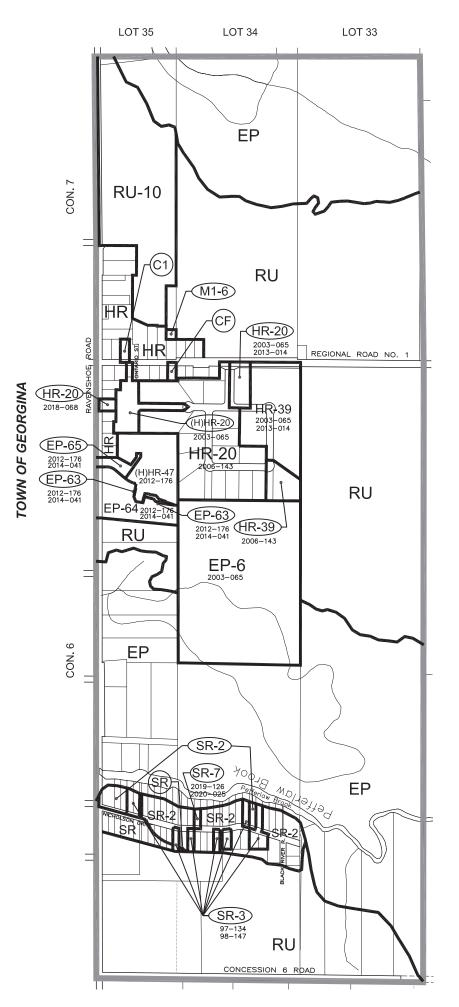
- EP ENVIRONMENTAL PROTECTION ZONE
- RE RECREATIONAL ZONE
- RU RURAL ZONE
- HR HAMLET RESIDENTIAL ZONE
- C1 HAMLET COMMERCIAL ZONE
- CF COMMUNITY FACILITY ZONE
- M1 RURAL INDUSTRIAL ZONE

#### Note:

This Schedule 'A6' has been prepared for consolidation purposes only. It incorporates those amendments to Schedule 'A6' as of December 31, 2023. For accurate reference, the original of the individual by-law should be consulted.

100 -----METRES

## ZONE MAP CORPORATION OF THE TOWNSHIP OF UXBRIDGE



## DETAIL OF UDORA AREA

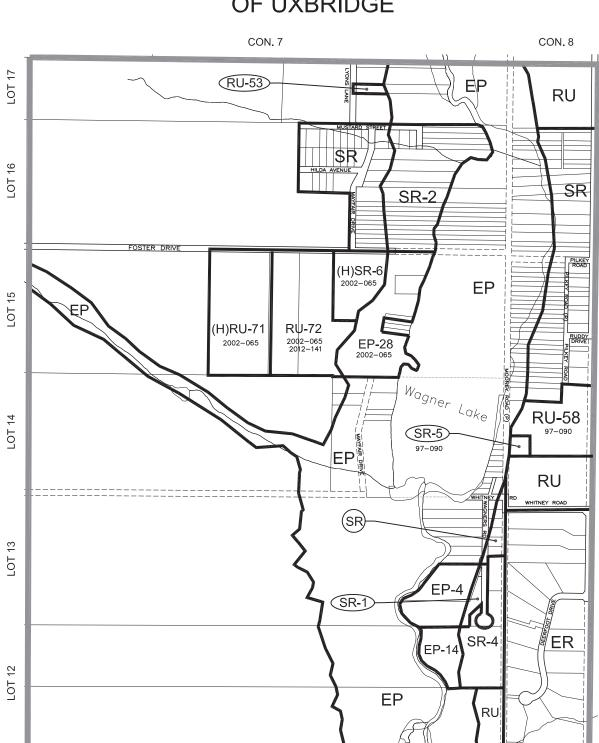
#### **GENERAL ZONE CATEGORIES**

- EP ENVIRONMENTAL PROTECTION ZONE
- RU RURAL ZONE
- SR SHORELINE RESIDENTIAL ZONE
- HR HAMLET RESIDENTIAL ZONE
- RH RESIDENTIAL HOLDING ZONE
- C1 HAMLET COMMERCIAL ZONE
- CF COMMUNITY FACILITY ZONE
- M1 RURAL INDUSTRIAL ZONE

#### Note:

This Schedule 'A6' has been prepared for consolidation purposes only. It incorporates those amendments to Schedule 'A6' as of December 31, 2023. For accurate reference, the original of the individual by-law should be consulted.





### ZONE MAP CORPORATION OF THE TOWNSHIP OF UXBRIDGE

## DETAIL OF WAGNER LAKE AREA

#### **GENERAL ZONE CATEGORIES**

- EP ENVIRONMENTAL PROTECTION ZONE
- RE RECREATIONAL ZONE
- RU RURAL ZONE
- HR HAMLET RESIDENTIAL ZONE
- SR SHORELINE RESIDENTIAL
- C1 HAMLET COMMERCIAL ZONE
- CF COMMUNITY FACILITY ZONE
- M1 RURAL INDUSTRIAL ZONE

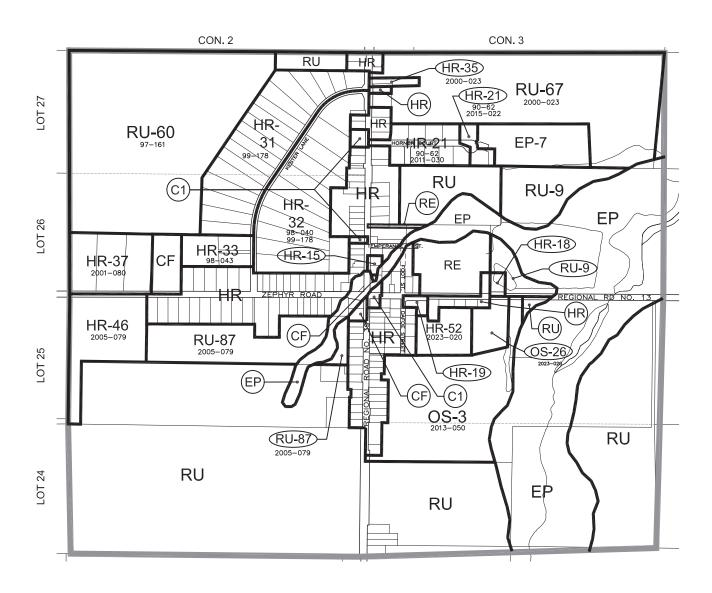
#### Note:

This Schedule 'A6' has been prepared for consolidation purposes only. It incorporates those amendments to Schedule 'A6' as of December 31, 2023. For accurate reference, the original of the individual by-law should be consulted.

50 100 200 METRES

Г

## ZONE MAP CORPORATION OF THE TOWNSHIP OF UXBRIDGE



## DETAIL OF ZEPHYR AREA

#### **GENERAL ZONE CATEGORIES**

- EP ENVIRONMENTAL PROTECTION ZONE
- RE RECREATIONAL ZONE
- RU RURAL ZONE
- HR HAMLET RESIDENTIAL ZONE
- C1 HAMLET COMMERCIAL ZONE
- CF COMMUNITY FACILITY ZONE
- M1 RURAL INDUSTRIAL ZONE



This Schedule 'A6' has been prepared for consolidation purposes only. It incorporates those amendments to Schedule 'A6' as of December 31, 2023. For accurate reference, the original of the individual by-law should be consulted.

Л 50 100 200 METRES